## Appendix A Colorado Cultural Resource Survey

Links to webpages containing "1403 - Architectural Inventory Form" are listed below:

Word format: Architectural Inventory Form <http://coloradohistory-oahp.org/crforms/word/1403f.doc>

PDF format: Architectural Inventory Form <http://coloradohistory-oahp.org/crforms/pdf/1403f.pdf>

#### Appendix B Harris Park Survey Project

The "Harris Park" survey project will encompass not only the Harris Park plat, but numerous small subdivisions to the north and east. It is recommended that a comprehensive survey be undertaken within the red boundaries on the following map (Figure 2); all properties highlighted in green should be intensive surveyed, while the remainder should have a reconnaissance level survey form completed. Three reconnaissance level survey forms should be developed for this project: one for 1940s frame ranch houses, one for 1950s brick ranch houses, and an additional form to cover miscellaneous buildings. Outside of the red boundary lines, a selective intensive level survey is recommended for all buildings highlighted in green (Figures 2 & 3).

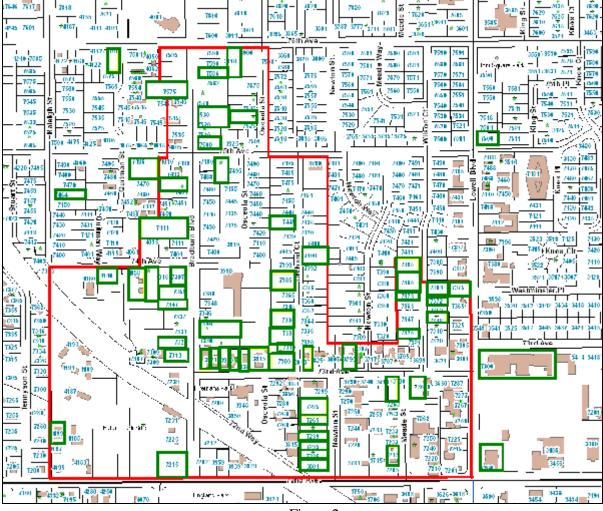
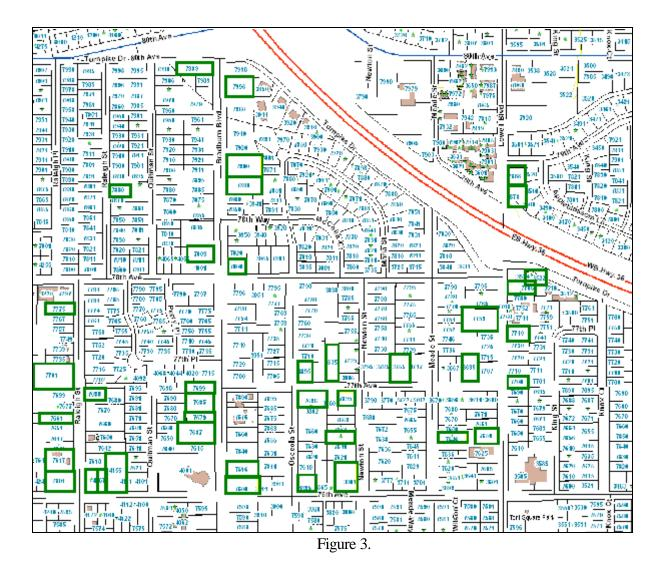


Figure 2



This project was recommended for Phase One priority due to several factors. It has the greatest concentration of buildings associated with Westminster's earliest historic contexts, as well as the greatest number of pre-WWII residential buildings. Photographs of some of the buildings are on the following pages. The project areas also contains the oldest commercial buildings in Westminster. There are several proposed community projects in the area which have the potential to affect historic resources, included two road improvement projects and design guidelines for infill development. Furthermore, these properties have experienced, or are likely to experience, the greatest pressure for redevelopment or alterations.



Historic commercial district on 73<sup>rd</sup> Avenue



Early 20th Century American Movement residences



Early 20<sup>th</sup> Century Revival Style residences



National Folk style residences



Examples of buildings influenced by Modern architectural styles

#### **Appendix C** Westminster University/Pillar of Fire: Phase I

The "Westminster University/Pillar of Fire: Phase I" survey project is proposed as a selective intensive level survey for all buildings which predate 1940, highlighted in green in Figure 4. Many of these buildings are among the best examples of early 20<sup>th</sup> Century American Movement residences in Westminster. The majority of these buildings are expected to have historical associations with the Westminster University/Pillar of Fire campus. Consequently, the associated historic context should be sufficiently developed in this survey project. Research for this phase of survey may help direct the phase II survey recommended for this area.

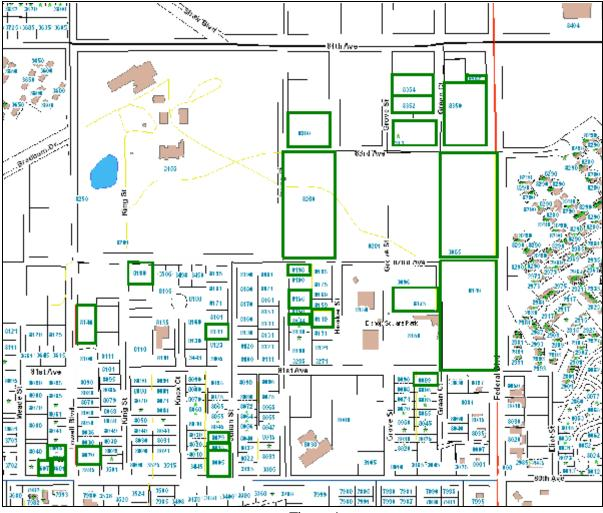


Figure 4



Craftsman bungalows



Early 20<sup>th</sup> Century American Movement residences



National Folk style houses

# **Appendix D** Westminster University/Pillar of Fire: Phase II

A comprehensive reconnaissance level survey for the remaining buildings within the red boundaries that were not covered by Phase I.

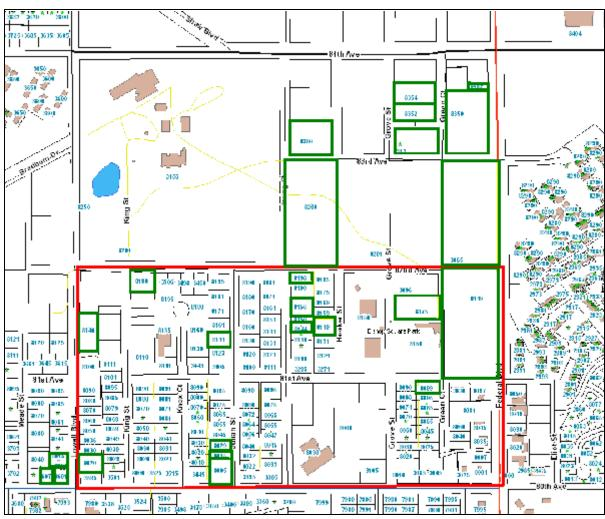


Figure 5. Pillar of Fire: Phase II reconnaissance survey

## \Appendix E Scattered residential and agricultural properties

Agricultural-related resources are among the most threatened in Westminster. It is hoped that the identification and evaluation of these resources will help raise awareness, and result in the preservation of some of the more significant examples. This survey project also proposes to complete the inventory of all pre-WWII residences in the city. Some of these were formerly associated with farms, but the residence is all that remains. Furthermore, some of the buildings clearly do not retain enough integrity to be considered eligible for the National or state registers. However, it is possible that research may uncover historic associations which might make these properties eligible for local listing. Furthermore, by completing the inventory of all pre-WWII buildings, an overall characterization of the number, type, and integrity of these buildings will make possible and accurate evaluation of the properties from this period. A listing of these scattered properties, along with some representative photographs, follows.





# List of Scattered Properties

Address Number	Street Name	Street Type	Year Built
10919	Yukon	St	1850
3924	72nd	Ave	1877
9300	Wadsworth	Blvd	1896
10500	Wadsworth	Blvd	1900
10461	Holland	Ct	1900
13860	96th	Ave	1900
13053	82nd	Ave	1900
7611	108th	Ave	1900
3463	76th	Ave	1901
7480	Sheridan	Blvd	1901
7195-7199	Lowell	Blvd	1902
13001	82nd	Ave	1902
7371	92nd	Ave	1902
4195	72 <sup>nd</sup>	Ave	1902
11785	80th	Ave	1903
12785	82nd	Ave	1904
10850	Wadsworth	Blvd	1904
8135	La Place	Ct	1907
13515	82nd	Ave	1908
8198	Irving	St	1910
3700	104th	Ave	1911
10175	Zephyr	St	1912
8020	Lowell	Blvd	1912
0020	Federal & 120th	Diva	1917
8190	Irving	St	1917
14501	Lipan	St	1917
12901	82nd	Ave	1919
9600	Indiana	St	1921
7255	Sheridan		1921
3601	80th	Ave	1922
11853-11859	Pecos	St	1922
0	Pecos & 120th		1922
7000	90th	Dr	1924
13950	82nd	Ave	1924
3607	80th	Ave	1924
12375	80th	Ave	1924
10180	Wadsworth	Blvd	1924
8001	Simms	St	1924
10290	Wadsworth	Blvd	1925
8015	Lowell	Blvd	1925
3686-3702	72nd	Ave	1926
7635 3950 3285 4499	Stuart 75th 76th 72nd	St   Ave   Ave   Ave	1927   1927   1927   1927   1927   1927

80th	Avo.	1927	
		1929	
		1929	
		1929	
		1929	
		1929	
		1929	
		1929	
Sheridan	Blvd	1929	
72nd	Ave	1929	
76th	Ave	1930	
Federal	Blvd	1930	
106th	Ave	1930	
108 <sup>th</sup>	Ave	1930	
69 <sup>th</sup>	PI	1930	
Wadsworth	Blvd	1931	
Indiana	St	1931	
Brentwood	Dr	1932	
100th	Ave	1933	
76th	Ave	1933	
80th	Ave	1934	
76th	Ave	1935	
82nd	Ave	1935	
Irving	St	1935	
Zephyr	St	1937	
Stuart	St	1937	
Irving	St	1939	
Wadsworth	Blvd	1939	
112 <sup>th</sup>		1945	
		-	
110 <sup>th</sup> & Federal			
Yukon	St		
	76thFederal106th108th69thWadsworthIndianaBrentwood100th76th80th76th82ndIrvingZephyrStuartIrvingWadsworth112thHuron110th & Federal	DoverSt96thAve96thAve96thAve96thAve96thAveSimmsSt80thAveSheridanBlvd72ndAve76thAveFederalBlvd106thAve69thPlWadsworthBlvdIndianaStBrentwoodDr100thAve76thAve80thAve76thAve76thAve80thAve76thAve80thAve76thAve81thAve76thSt2ephyrStStuartStIrvingStVadsworthBlvd112thAveHuronSt110th & FederalIto	



Appendix F "California Ranch" property type

Figure 6. Stuart Place

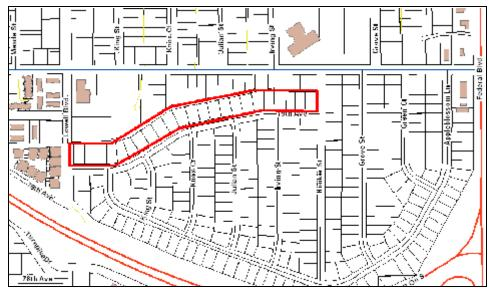


Figure 7. 79<sup>th</sup> Avenue







# **Appendix G** *Transportation resources*

These buildings date from the early 20<sup>th</sup> century through the 1950s and early 1960s. Although their numbers are few, many are likely threatened by redevelopment.

Address Number	Street Name	Street Type	Year Built
3750	72 <sup>nd</sup>	Ave	1927
3315	72 <sup>nd</sup>	Ave	1965
3305	72 <sup>nd</sup>	Ave	1966
3959	72 <sup>nd</sup>	Ave	1954
2780	72 <sup>nd</sup>	Ave	1964
3590	72 <sup>nd</sup>	Ave	1967
2785	72 <sup>nd</sup>	Ave	1962
8097	Federal	Blvd	1968
8001	Federal	Blvd	1956
7101	Federal	Blvd	1948





This motel court will likely be demolished prior to survey.

Appendix H Westminster's post-WWII neighborhoods: the 1950s

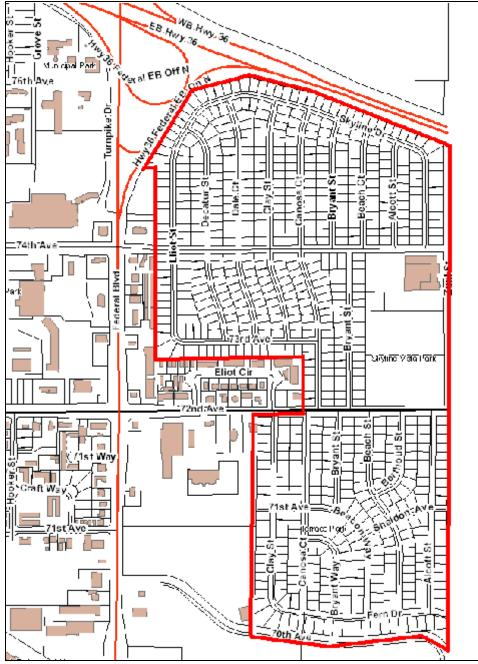


Figure 8. Park Terrace & Skyline



Figure 9. Shaw Heights



Figure 10. Westminster Hills

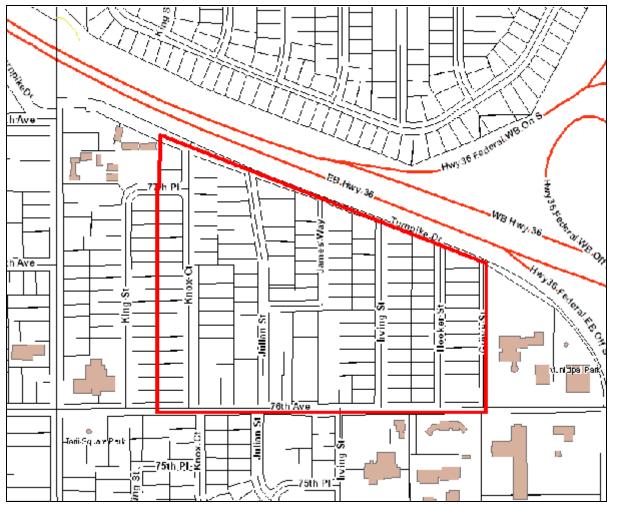


Figure 11. Les Lea Manor & Knox Court

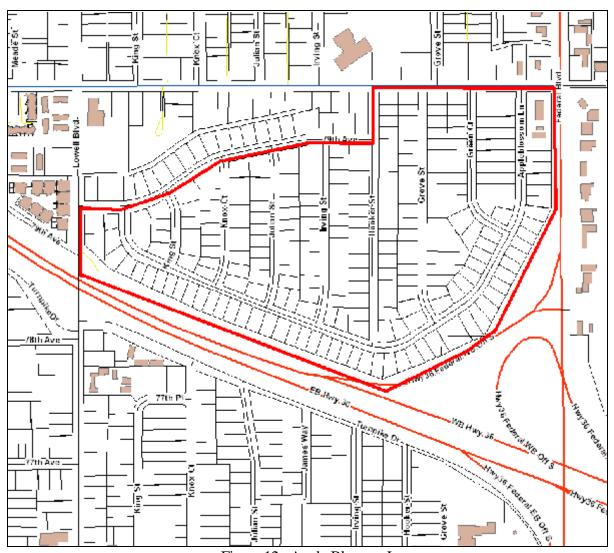


Figure 12. Apple Blossom Lane











Appendix I Westminster's post-WWII neighborhoods: the 1950s, cont.

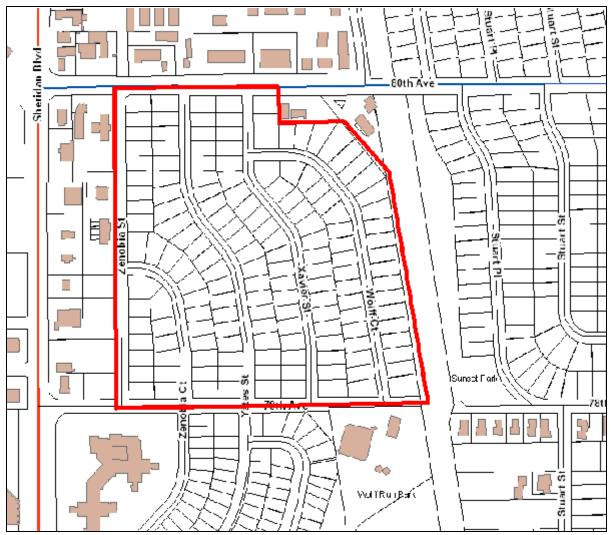
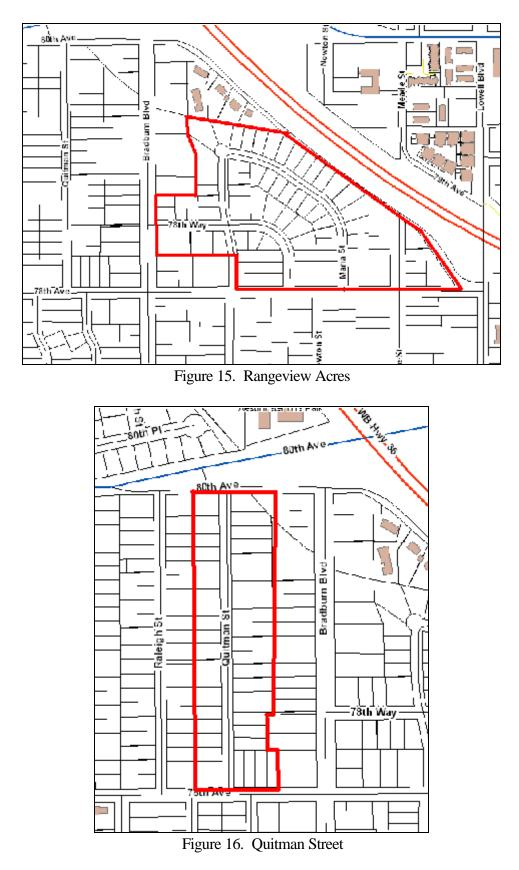


Figure 13. Hillsdale & Sunset

7235     7230     7235     7235       7225     7220     7225     722       7215     7210     7215     72       7205     7200     7205     72       6reenwood Subdivision     720	0 7221 0 7220 0 7211 0 7210	7231     7230       7221     7220       7211     7210       7201     7200       Resewood Su		7230 7220 7225 66 4 56 4 56 56 56 56 56 56 56 56 56 56 56 56 56	00 7230			
ViewE states Subdivision 7191	7192 7193	7194 7195	7160	44 2757	×160			
1et Pl / ////////////////////////////	7182 7183	7184 7185	7150	7151	7150			
7152 7141	7172 7173 7162 7163	7174 7175	7140	7141	. 7140			
7440 7424	7152 7153	7154 7155	7140		1140			
7130 7151	7142 7143	7144 7145	7130	7131	7130			
1120	7132 7133	7134 7135	7120		7120			
7110 7121	7122 7123	7124 7125	7110	7111				
7112 7100 7111	7112 7113 g	7114 7115			7110			
7070     7101       N     7061     7060     7091	7102 7103 m 7092 7093 0	7104 7105 0	7100	7101				
	>	7094 7095	7060					
	7002 7003	7084 7085	70.50		Park Addition			
1054 7041 7040 7071	7072 7073	7074 7075	7050	7051	7050			
7044 7031 7030 7061	7062 7063	7064 7065	7040	7041	7040 p			
70 <sup>34</sup> 7021 7020 7051 7020 7041	7052 7053	7054 7055 7044 7045		7031	7030			
7024 7011 7010 7031	7032 7033	7034 7035	7020	7021	7020			
4941 4931 0th PI	7022 7023	7024 7025	7010	7011				
7011	7012 7013	7014 7015						
7007 7007 7007 7001	7002 7003	7004 7005	7000	7001	7000			
7								
$\begin{array}{c ccccccccccccccccccccccccccccccccccc$								
6930 6915 6 2 2 6 6926 6926 4699 60 2 5 6 5 6 5 6 5 7 5 6 5 7 5 7 5 7 5 7 5 7								

Figure 14. Lake Park



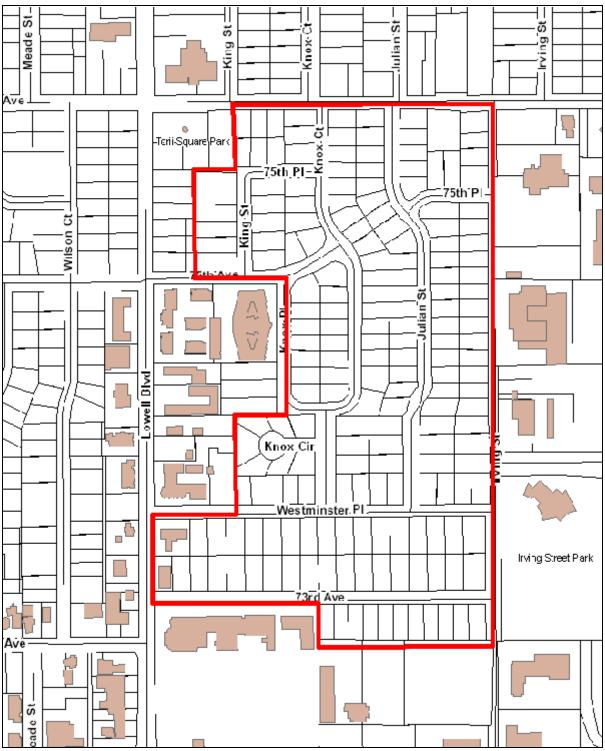


Figure 17. Westminster Additions

92.75 <0<sub>0</sub> Quitman Sunset Ridge, Filing No. 4 922S g Solo ŝ 92nd Ave . Tennyson ŝ rthridge Man Ridgemor ົທ Perry. s Raleigh ŝ ö Utica ( ica 90<sub>40</sub> nridge Manor, Filing No. 2 90th Ave 90<sub>30</sub> iart St ທ à Shaw Heights Tenth Filing — Shaw Heighte Fighth Filing

Appendix J Westminster's post-WWII neighborhoods: the 1960s

Figure 18. Northridge Manor

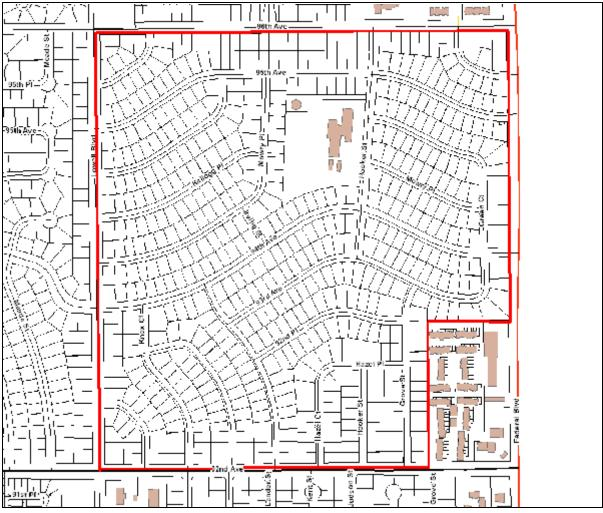


Figure 19. Sunset Ridge & Mor Ridge

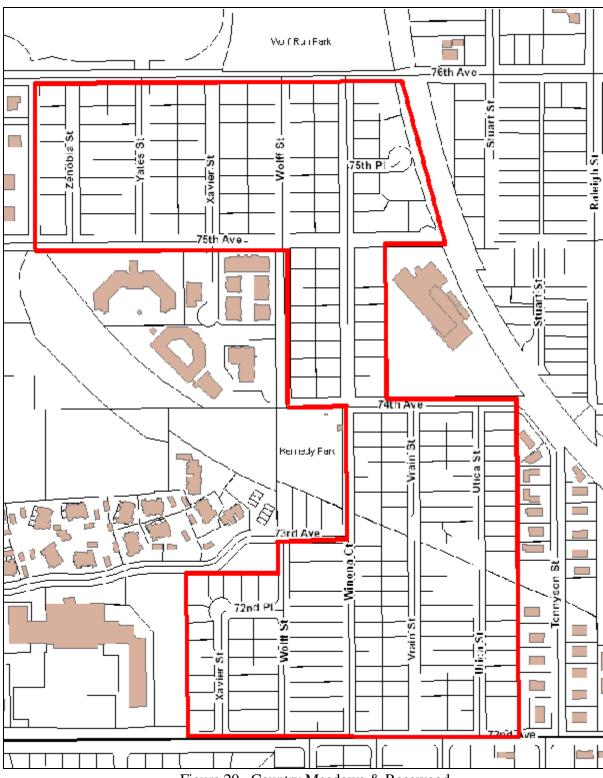


Figure 20. Country Meadows & Rosewood

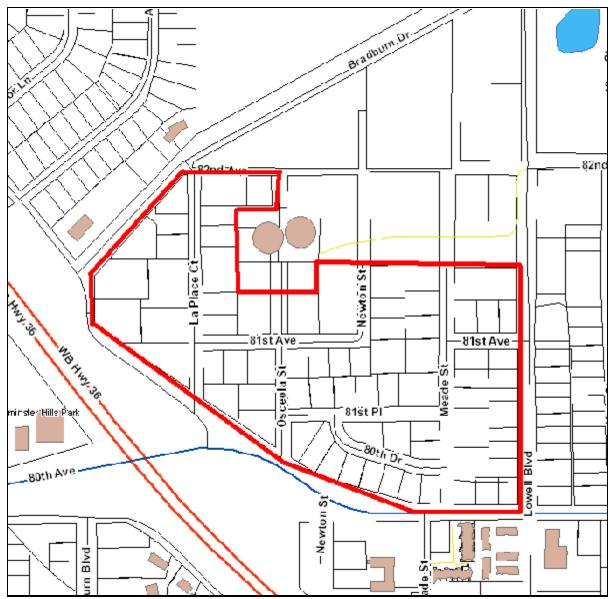


Figure 21. Bryant Park, Mundhenkes, & Observatory Heights